# Play Spaces in South & West Fife





Ward 1 **West Fife and Coastal** Villages

Kincardine, Culross High Valleyfield Low Valleyfield Saline, Steelend Newmills, Torryburn Blairhall, Comrie, Oakley, Carnock, Gowkhall

Ward 5 Rosyth

Crombie Charlestown Limekilns Rosyth

Ward 6 Inverkeithing and **Dalgety Bay** 

North Queensferry Inverkeithing **Dalgety Bay** Aberdour

Photograph courtesy of Play Scotland

# introduction



From 21st August and 10th December 2019, you can take part in our discussion on the future of play spaces.

Play spaces include equipped play parks, greenspace with play features (e.g slopes for sliding, logs for climbing on), and greenspaces for playing in, (e.g parks and woods). We are looking at the future of Fife Council play spaces.

We need a long term plan as there are a number of issues with play spaces. Most of the play equipment will be at the end of its safe use in the next ten years. Many of the play parks can only be used by children under the age of 5.

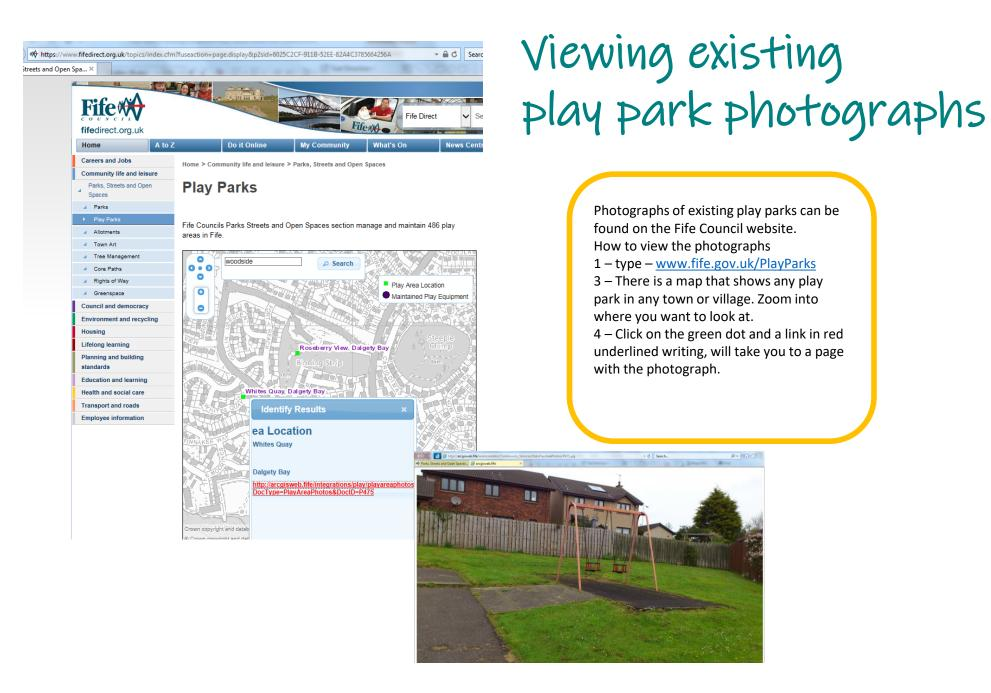
Fife Council has a draft Play Spaces Strategy to address these challenges. If the Council approve the strategy, it will:

- be used to secure funding for upgrading play parks,
- ensure play parks have a range of equipment that can be used by all ages of children
- transform many greenspaces into play spaces

After the let's talk discussion, a report will be compiled. This will be used to aid councillors on approving the strategy.

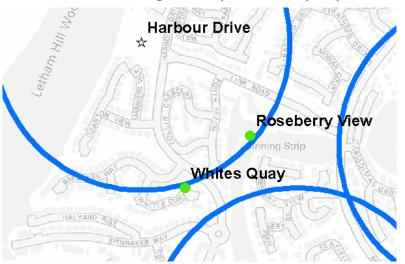
In this report you will find our proposal maps for Fife Council play spaces for towns and villages in South & West Fife. We have not included proposals for play equipment in school grounds or maintained by housing factors or housing associations.

If you have any comments on the proposals for your town or village we would like to hear from you. Click on the link and leave comments there. https://fif.communitychoices.scot/legislation/processes/3/debate



# Map symbols

Green dot – greenspace for play





We will transform some greenspaces which have only a couple of pieces of manufactured play equipment for toddlers into play spaces with lots of different play features.

For example in Dalgety Bay we propose to create a new local play park( Harbour Drve) which would be 5 minutes walk from White's Quay





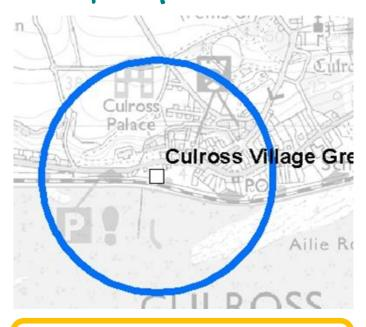







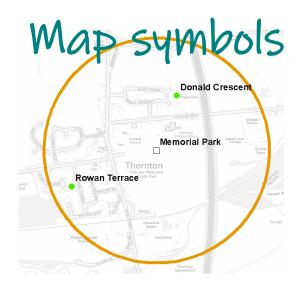


# Map symbols Blue circle / Local Play Park



Within the blue circle, people can walk along streets with in 5 minutes to a local play park.

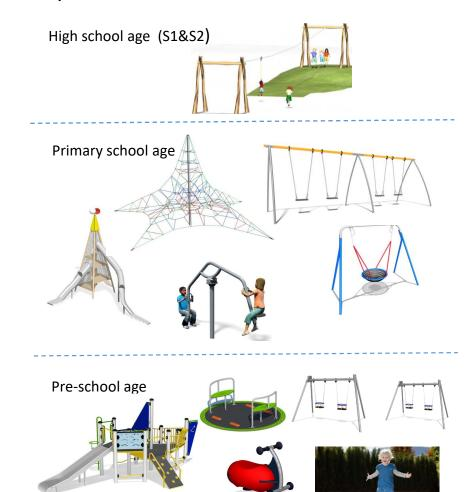




### Orange circle / Town Play Park

In some towns and villages we propose larger play parks that have more equipment and where people will walk or cycle.

In Thornton we think this can be the main play park for the village



Equipment we propose to have in all town play parks



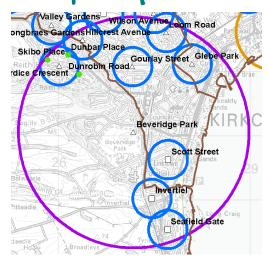




Photographs of Thornton Public Park Play Park

# Map symbols

## Purple circle / Destination Play Park



In the larger towns we propose destination play parks. These have equipment for the widest range of ages and the travel distance is 1.8km.

In Kirkcaldy we propose Beveridge Park Play Park to be the destination play park. In the town there is a number of local and town play parks too.

### high school age









Equipment we propose to have in all destination play parks

### Photographs of Beveridge Park, Play Park, Kirkcaldy









